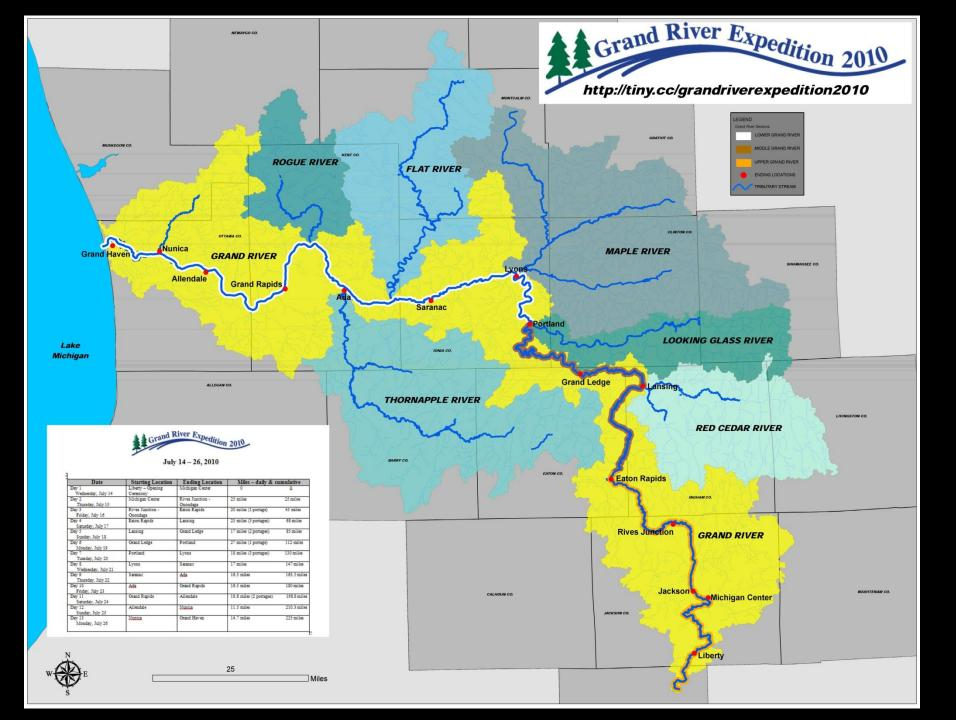
Upper Grand River

Water Trail

Photo: Grand Rapids Press



Partners: Grand River Watershed Alliance Grand River Environmental Action Team (GREAT) Jackson County Drain Commissioner **City of Jackson Parks Jackson County Parks Jackson County Health Department** Land Information Access Association (LIAA) **Region 2 Planning Commission Jackson County Conservation District** City of Eaton Rapids Local Townships Legacy Land Conservancy Potawatomi RC&D Council Quiet World Sports Middle Grand River Organization of Watersheds (MGROW) Lower Grand River Organization of Watersheds (LGROW) Michigan Department of Natural Resources






Photo: Upper Grand River Watershed Alliance

71











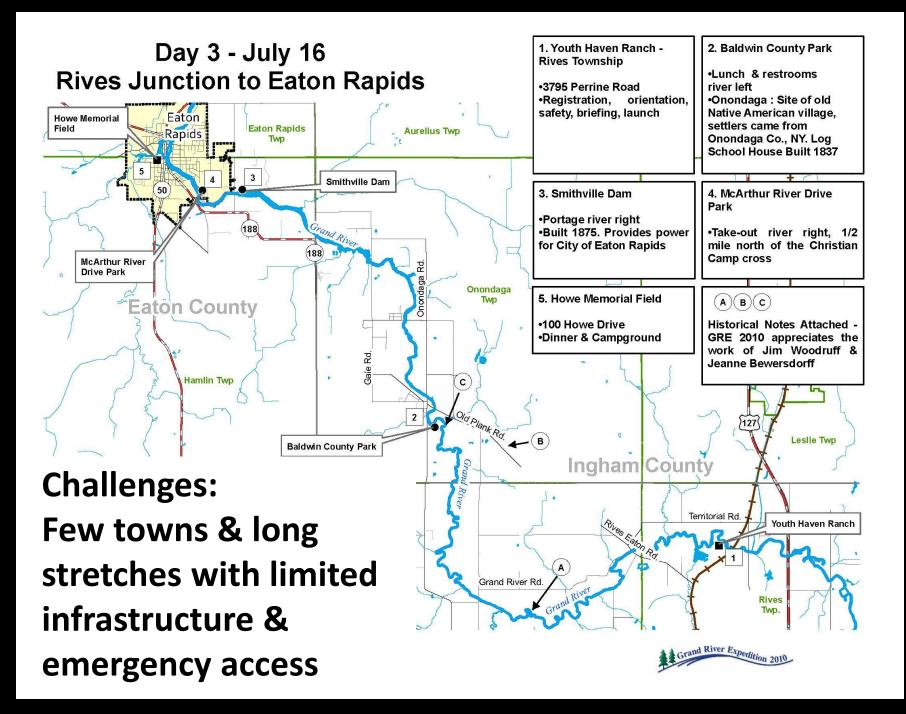
Photo: Lansing State Journal



And the analysis of the analys

Process To Date:

- Formed local planning committee
- Explored funding
- Communities/groups donated \$ for LIAA contract
- 1 Public Open House todate
- Identified 16 primary access sites to focus on for improvement



Challenges: Woody Debris Management

Challenges: No Camping Facilities

Photo: Grand Rapids Press

Moving Forward:

- Access inventory for other major tributaries
- Draft Master Plan by year-end
- Additional Open Houses
- Tackle challenges

dille

III of Julilly

 Continue partnership with MDNR, MGROW, LGROW,& others for headwaters to Lake Michigan trail & designation
Coordinate signage, paddle guides, etc.